


Lanesboro Historic District Streetscape view of Bldgs 32, 31, 30, 29, 28, 27, 26, 25 & 12 (left to right) looking SE along parkway from Coffee Street Lanesboro. MN: Fillmore County Charles W. Nelson 1982 Minnesota Historical Society, 690 Cedar Street, St. Paul, MN 55101 No contact number



Lanesboro Historic District Aerial view of commercial & industrial areas of Lanesboro Historic District. Former mill pond is filled - in area now under cultivation at right center of photo. Lanesboro, MN; Fillmore County Charles W. Nelson 1982

Minnesota Historical Society, 690 Cedar Street, St. Paul, MN 55101 No contact number



Lanesboro Historic District View looking north in Lanesboro Historic District along parkway from intersection with Hillcrest Lanesboro, MN; Fillmore County Charles W. Nelson 1982 Minnesota Historical Society, 690 Cedar Street, St. Paul, MN 55101 No contact number



- Lanesboro Historic District View looking south in Lanesboro Historic District along parkway from intersection with Hillcrest Lanesboro, MN; Fillmore County Charles W. Nelson 1982
- Minnesota Historical Society, 690 Cedar Street, St. Paul, MN 55101 No contact number



Lanesboro Historic District Streetscape view of Bldgs. 25, 26, 27, 28, 29, 30, 31, 32, and 37 (right to left) facing NE along parkway from Elmwood. Lanesboro, MN; Fillmore County Charles W. Nelson 1982 Minnesota Historical Society, 690 Cedar Street, St. Paul, MN 55101 No contact number



- Lanesboro Historic District Structure #3 and Bldg. #6 (left to right)
- Lanesboro, MN; Fillmore County Charles W. Nelson
- 1982
- Minnesota Historical Society, 690 Cedar Street, St. Paul, MN 55101 No contact number



Lanesboro Historic District Streetscape view of Bldgs 14. 15. 16, 17, 18, 19, 20, 21, 22, 23, 24 (left to right) looking NW along Parkway from Elmwood Lanesboro, MN; Fillmore County --Charles W. Nelson 1982Minnesota Historical Society, 690 Cedar Street, St. Paul. MN 55101 No contact number



Lanesboro Historic District Streetscape view of Bldgs. # 24. 23, 22, 21, 20, 19, 18, 17, 16, 15, and 14 (right to left) looking SW along parkway from Coffee Street. Lanesboro, MN; Fillmore County Charles W. Nelson 1982 Minnesota Historical Society, 690 Cedar Street, St. Paul, MN 55101 No contact number



Lanesboro Historic District Streetscape view of Bldgs. 36, 35, 34 33, 32, & 24 (left to right) looking SW along Coffee Street from railroad tracks. Lanesboro, MN; Fillmore County Charles W. Nelson 1982 Minnesota Historical Society, 690 Cedar Street, St. Paul, MN 55101 No contact number



Lanesboro Historic District Streetscape view of Bldgs. 36.35. 34, 33, 32, 31 (left to right) facing SE along Coffee Street from parkway Lanesboro, MN; Fillmore County Charles W. Nelson 1982 Minnesota Historical Society, 690 Cedar Street, St. Paul, MN 55101 No contact number



- Lanesboro Historic District Streetscape view looking north along parkway showing Bldg. #6 on extreme left.
- Lanesboro, MN; Fillmore County Charles W. Nelson 1982
- Minnesota Historical Society, 690 Cedar Street, St. Paul, MN 55101
- No contact number



Lanesboro Historic District Streetscape view of Bldgs. 12, 11 & 10 (left to right) facing SE along parkway from Elmwood. Lanesboro, MN; Fillmore County Charles W. Nelson 1982

Minnesota Historical Society, 690 Cedar Street, St. Paul, MN 55101 No contact number



Lanesboro Historic District #37 Scanlon General Store Lanesboro, MN; Fillmore County Charles W. Nelson 1982

Minnesota Historical Society, 690 Cedar Street, St. Paul, MN 55101 No contact number



Lanesboro Historic District View looking SW along railroad track right-of-way. Bldg. #36 at extreme right; Bldg. #7 in center; and Bldg. #13 in rear left. Lanesboro, MN; Fillmore County Charles W. Nelson 1982 Minnesota Historical Society, 690 Cedar Street, St. Paul, MN 55101 No contact number




Lanesboro Historic District Sons of Norway Lodge No. 376 Lanesboro, MN: Fillmore County Robert Frame 1980 Minnesota Historical Society, 690

Minnesota Historical Society, 690 Cedar Street, St. Paul, MN 55101 03778/5



Lanesboro Historic District Bldgs #7 & 8 (left to right) Lanesboro, MN; Fillmore County Robert Frame 1981

Minnesota Historical Society, 690 Cedar Street, St. Paul, MN 55101 04136/5




Lanesboro Historic District Structure #38 - C.M. & St. Paul Railway Bridge Lanesboro, MN; Fillmore County Robert Frame 1981 Minnesota Historical Society, 690 Cedar Street, St. Paul, MN 55101 04137/8



Lanesboro Historic District Bldg. 2. Lanesboro Power Station Lanesboro, MN: Fillmore County Robert Frame 1981 Minnesota Historical Society, 690 Cedar Street, St. Paul, MN 55101

04137/15



Lanesboro Historic District: #1 Lanesboro Stone Dam Lanesboro, MN; Fillmore County Robert Frame 1980 Minnesota Historical Society, 690 Cedar St., St. Paul, MN 55101 Facing North 03788/16



- Lanesboro Historic District: #4 James Thompson House Lanesboro, MN; Fillmore County Robert Frame 1980
- Minnesota Historical Society, 690 Cedar St., St. Paul, MN 55101 Facing Northwest 03788/19



- Lanesboro Historic District: #29-28-27, (left to right) Galligan Block, Ford Building, Bank of Lanesboro & U.S. Post Office Lanesboro, MN; Fillmore County
- Robert Frame
- 1980
- Minnesota Historical Society, 690
- Cedar St., St. Paul, MN 55101 Facing Southeast 03778/12



Lanesboro Historic District: #14-15-16 (Left to right) Thompson & Thompson Store, Nelson & Nepstad Store, Nelson & Look Store

Lanesboro, MN; Fillmore County Robert Frame 1980

Minnesota Historical Society, 690 Cedar St., St. Paul, MN 55101 Facing Northwest 03778/16